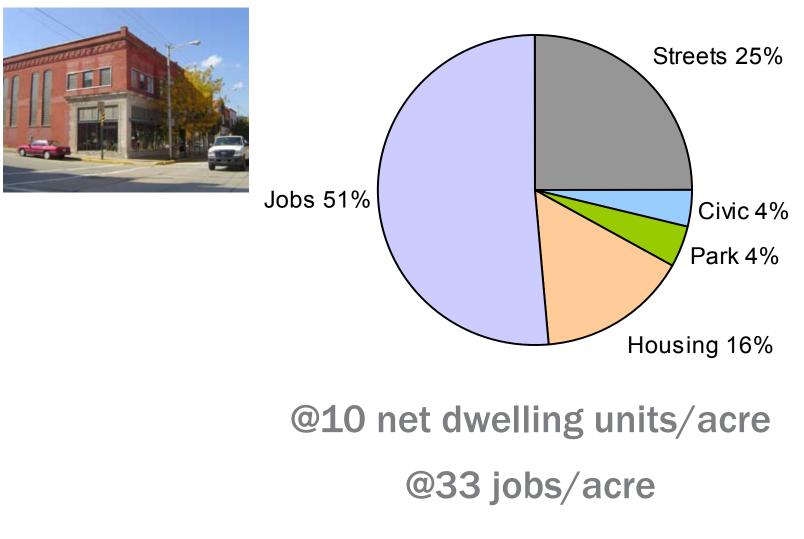
US ROUTE 30 Master Plan

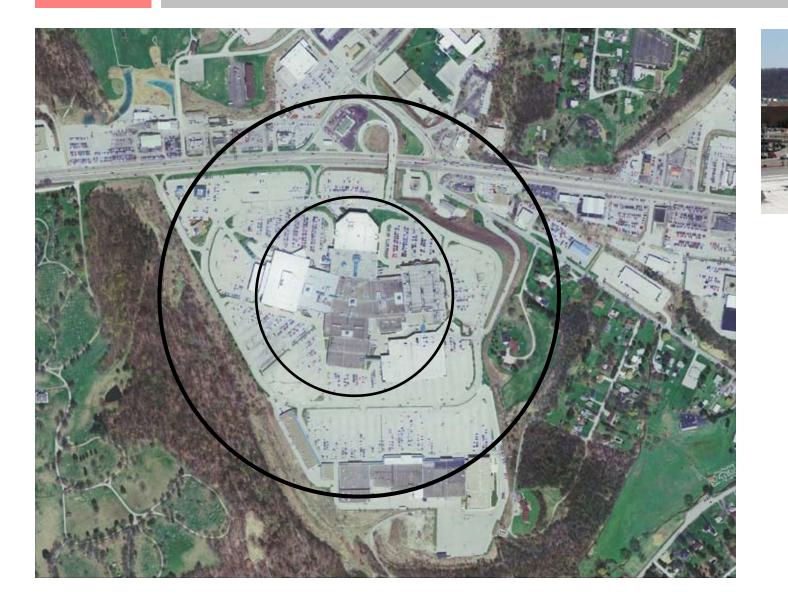
PLACETYPES

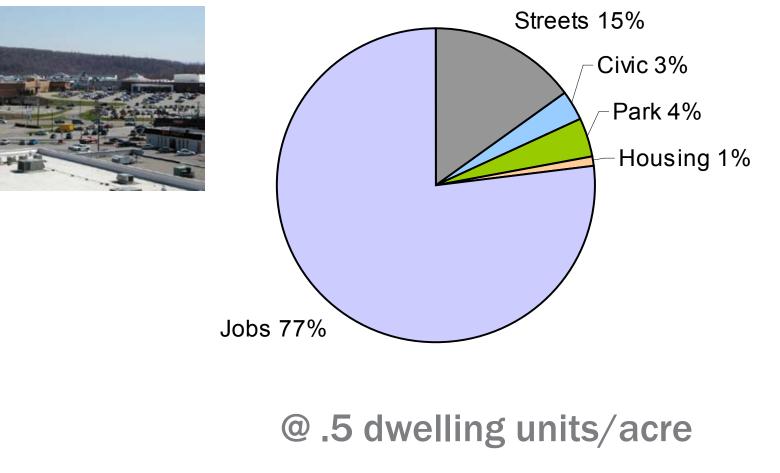
urban mixed use






suburban retail



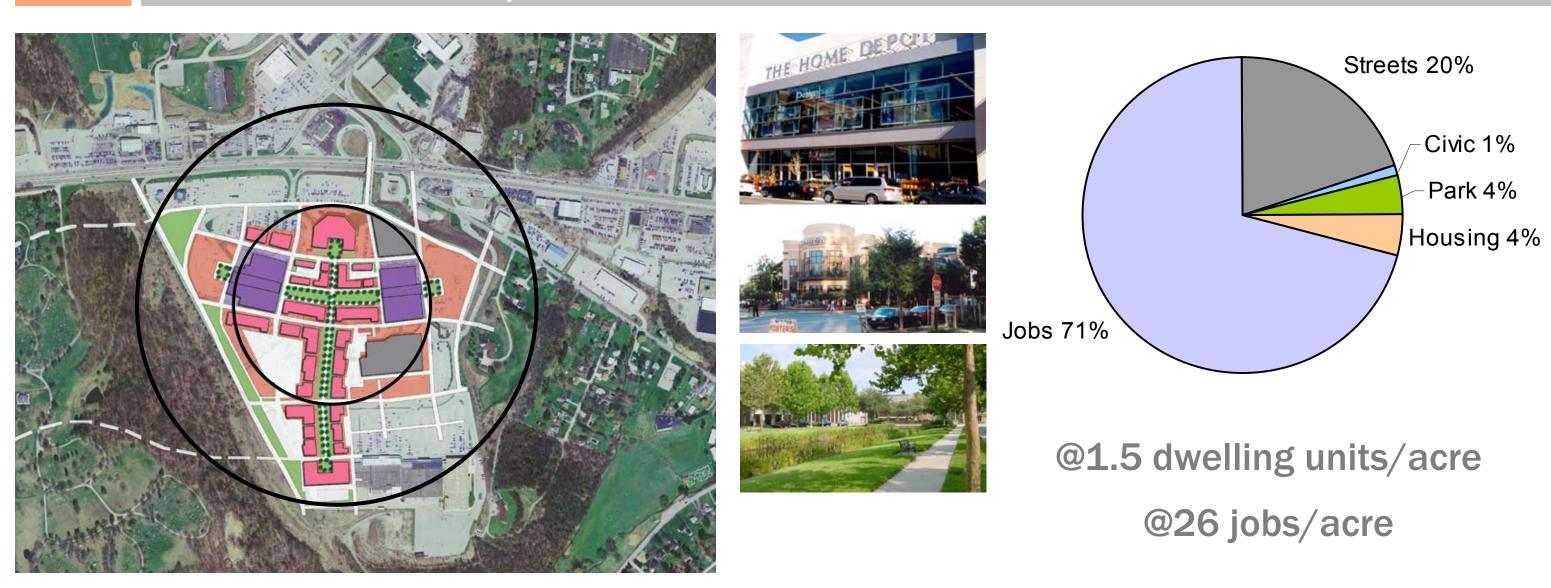


@16.5 jobs/acre

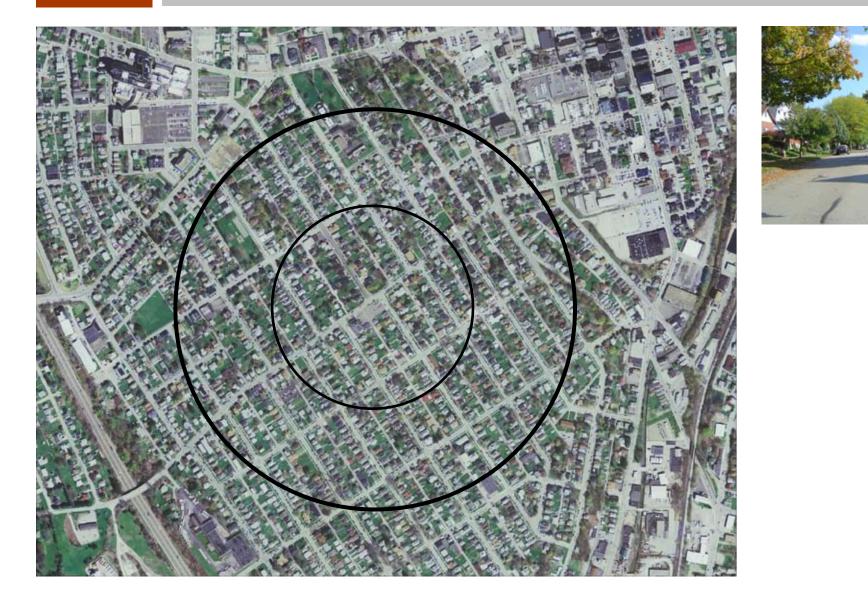
urban mixed use optimized

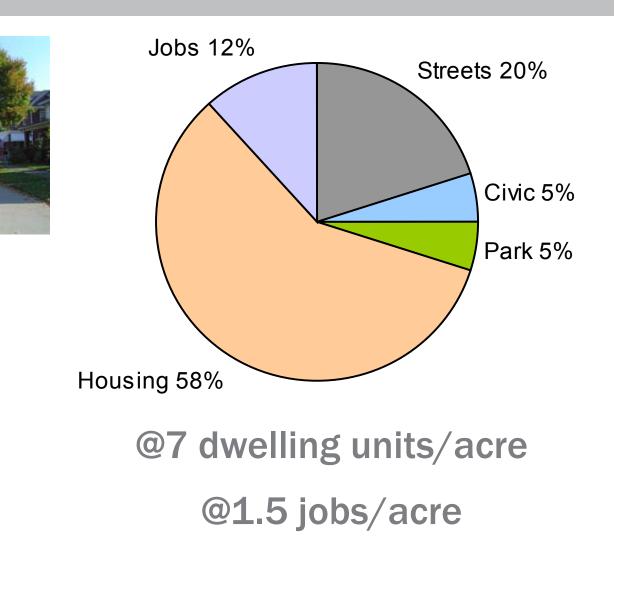


suburban retail optimized



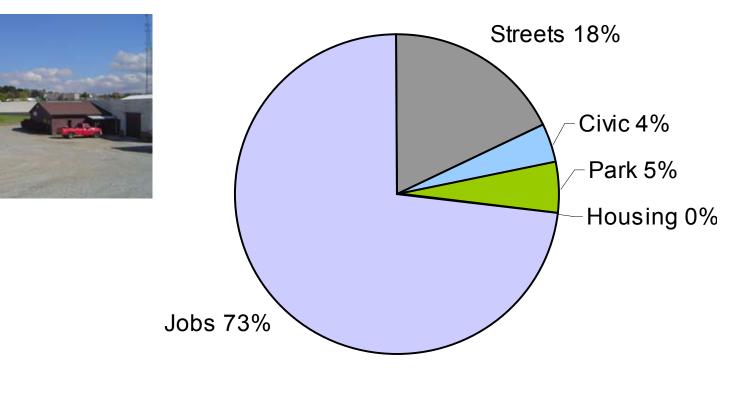
urban residential





suburban office





@ 0 dwelling units/acre @37 jobs/acre

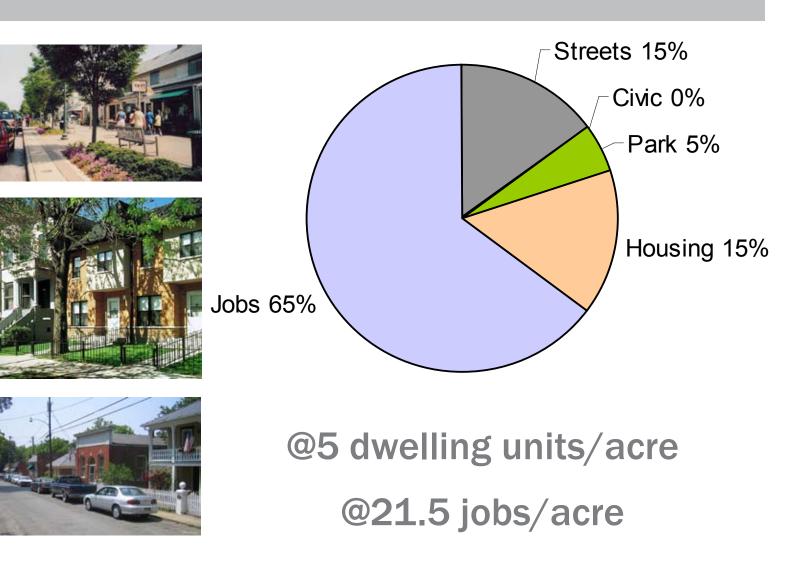


employment institutional



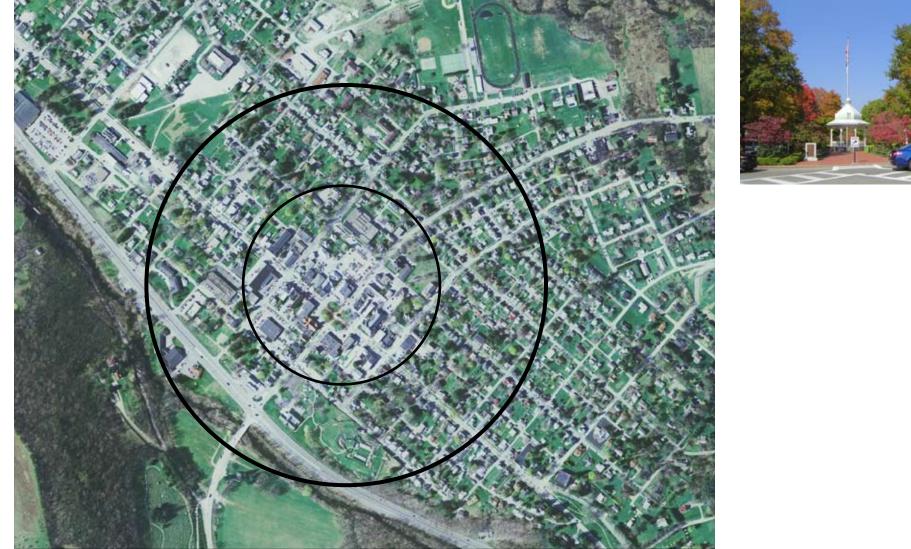
suburban mixed use optimized

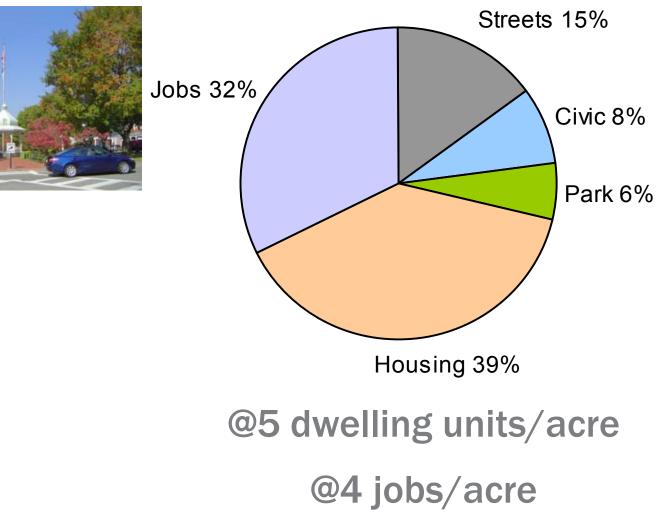




rural mixed use village


rural residential






suburban residential







Park 8%

